




# ADVANCED DATA CHAIN TECHNOLOGIES FOR THE NEXT GENERATION OF EARTH OBSERVATION SATELLITES SUPPORTING ON-BOARD PROCESSING FOR RAPID CIVIL ALERTS

Dr. Murray Kerr Deimos Space – Madrid, Spain

2<sup>nd</sup> of October 2020 E-poster



















This project has received funding from the European Union's Horizon 2020 research and innovation programme under grant agreement No 776311



## Importance of Latency in Satellite based Remote Sensing



**System Responsiveness** is a driver for time-critical EO services (e.g. disasters, emergency response, forecasting, financial, security), both for NRT and real-time services

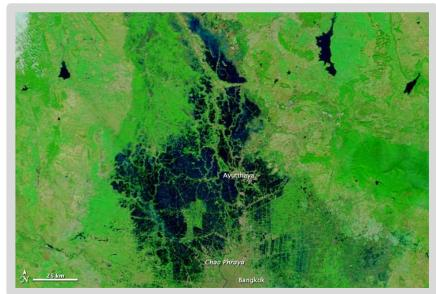
As part of this responsiveness, **EO Product latency** is an important contributor

e.g. current latencies of civil emergency products are between 20 minutes and several hours

Improved systems are required



2011 Floods, (Ayutthata, Thailand) "NASA Space Data Can Cut Disaster Response Times, Costs", NASA, 2019







## **EO-ALERT H2020 Project: Solution for Very Low Latency Products**



Goal: to address the need for increased data chain throughput and real-time products

 Develop a new approach for the provision of very low latency Earth Observation (EO) data products, exploiting the flight segment processing capabilities

#### **Latency goal of 1 minute**

Idea: focus on the EO product and what is needed with very low latency

- Move key EO data processing elements from the ground segment to the satellite
- Prove this for various EO instruments
  - TerraSAR-X (SAR) VHR satellite
  - DEIMOS-2 (OPT VIS/NIR) VHR satellite
  - MSG SEVIRI (Multi-spectral VIS/TIR)
- Test in two scenarios: ship detection/classification and extreme weather detection/tracking











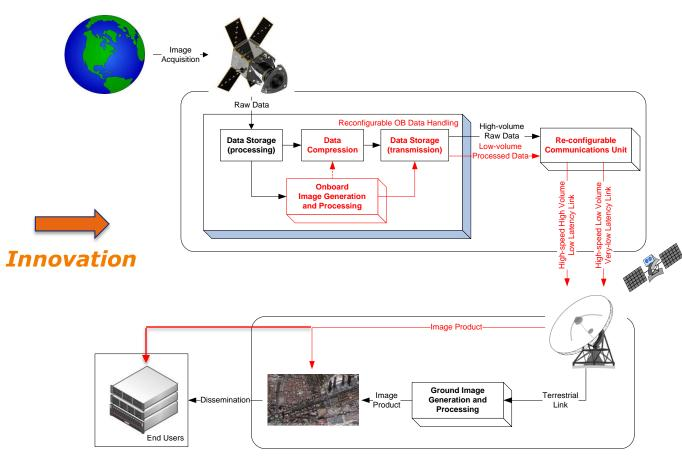
### **EO-ALERT Project Innovation**



#### Classical EO Data Chain

### \_\_Image Acquisition → OB Data Handling High-volume Data Storage Data Storage Raw Data - Communications Unit (processing) (transmission) **Ground Image** Terrestrial Generation and Link Processing

### "New" EO Data Chain







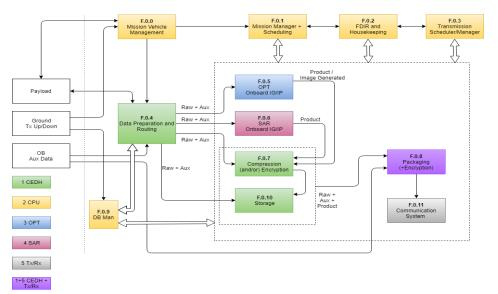
## **EO-ALERT Project Results Functional & Physical Architecture**

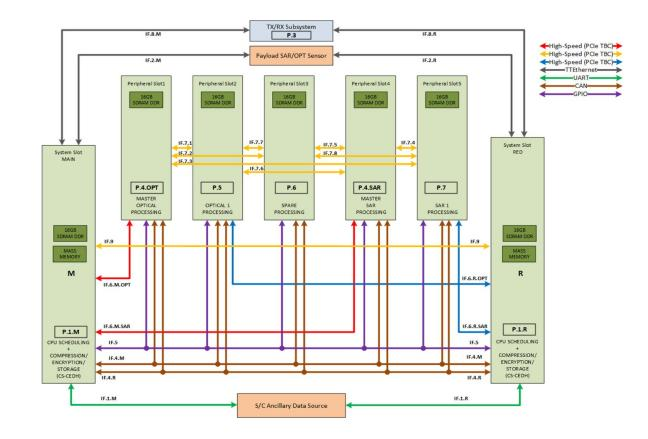


New C&DH architecture provides for on-board data prioritisation and global real-time EO product/information generation and delivery

Uses global communications relay

TRL 4/5 in 2020/2021 with Avionics Test Bench (ATB) testing











## **EO-ALERT Project Results Latency from current HW testing**



#### **Current Product Latencies**

- Example of EMSA Vessel Detection Service (VDS)-like products
  - ship detection, classification, positioning
- HW tested (OBC & FPGA)
- TSX and DEIMOS-2 payload data

#### On-board SAR product tested

- L1B & VDS
- TSX StripMap mode
- ~ 4m resolution; 30 km swath

#### On-board Optical product tested

- L1B & VDS
- DEIMOS-2 PAN
- ~ 0.9m resolution; 10km swath



- ~ 35 seconds for SAR image and ship product generation on-board
- ~ 35 seconds for global FS-GS comms
- ~ 70 seconds for E2E global delivery

OPTICAL (DEIMOS-2)

- ~ 20 to 40 seconds for OPT image and ship product generation on-board
- ~ 35 seconds for global FS-GS comms
- ~ 55 to 75 seconds for E2E global delivery

✓ Goal of 1 minute E2E product generation and delivery








## **EO-ALERT Project Results Ship Detection**

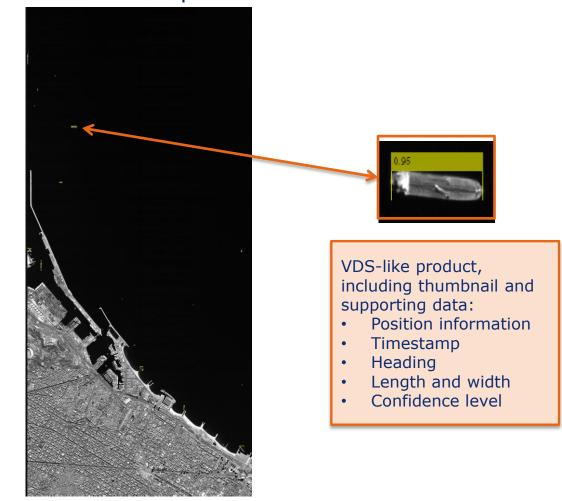


#### **EMSA VDS-Like Product**

TSX Example Case



#### **DEIMOS-2 Example Case**










## **EO-ALERT Project Results Extreme Weather Detection (Nowcasting)**



### EUMETSAT Rapidly Developing Thunderstorm (RDT)-Like Product






Min Temp. -35.4 Max Temp. -24.9

•••



Min Temp. -31.1 Max Temp. -25.3

• • •



ID 3 LAT 31.186459 LON 29.566574 Min Temp. -38.2 Max Temp. -25.3

•••



### **Follow Us and Contact Us**



DEIMOS Space



EO ALERT H2020 Project





http://www.deimos-space.com/



@ElecnorDeimos



murray.kerr@deimos-space.com



http://www.eo-alert-h2020.eu/



EO ALERT H2020 Project



@EOALERT

The consortium is open to joint <u>exploitation</u> of these technologies in future EO missions

















